ALDERHOLT MEADOWS

APPENDIX 8.1: Figures supporting LVIA


JANUARY 2023







4256



This document has been prepared for the exclusive use of the commissioning party and unless otherwise agreed in writing by Urban Initiatives Studio Limited, no other party may copy, reproduce, distribute, make use of, or rely on its contents. No liability is accepted by Urban Initiatives Studio Limited for any use of this document, other than for the purposes for which it was originally prepared and provided.

Opinions and information provided in this document are on the basis of Urban Initiatives Studio Limited using due skill, care and diligence in the preparation of the same and no explicit warranty is provided as to their accuracy. It should be noted and is expressly stated that no independent verification of any of the documents or information supplied to Urban Initiatives Studio Limited has been made.

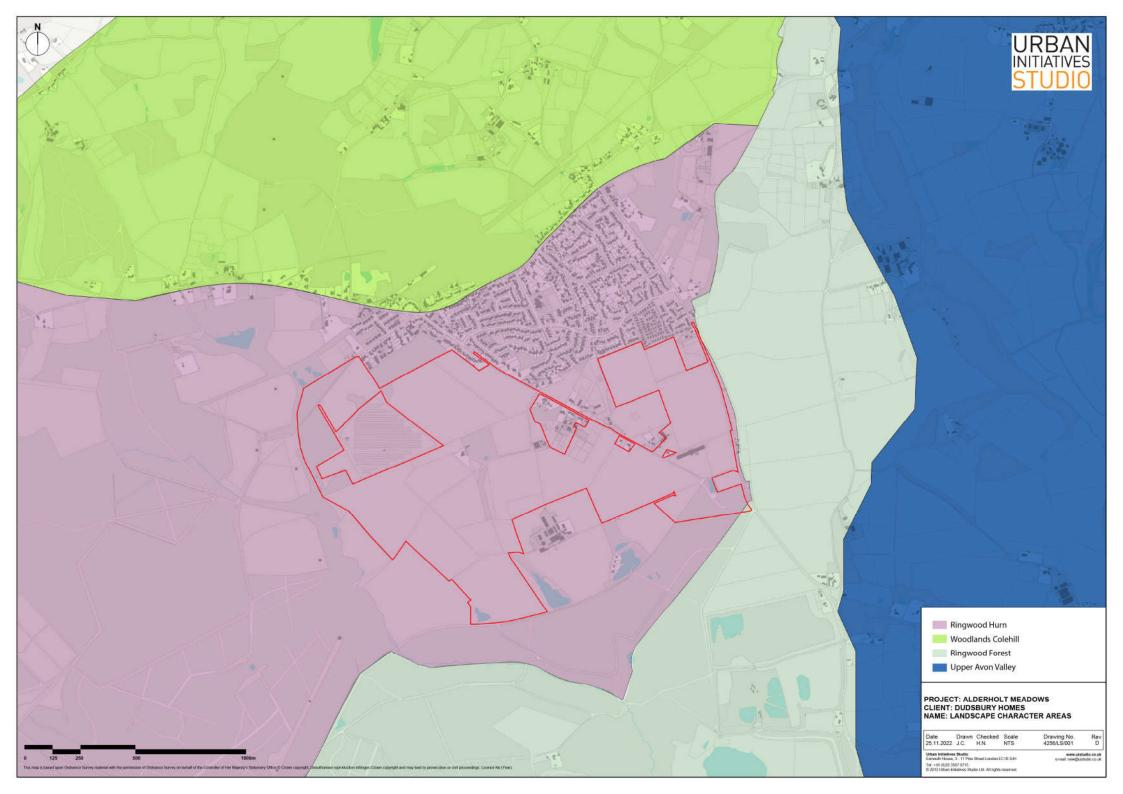
All maps in this report are reproduced from Ordnance Survey material with the permission of Ordnance Survey on behalf of the Controller of Her Majesty's Stationery Office, Crown Copyright. Unauthorised reproduction infringes Crown Copyright and may lead to prosecution or civil proceedings. Ordnance Survey 100021551 (2022)

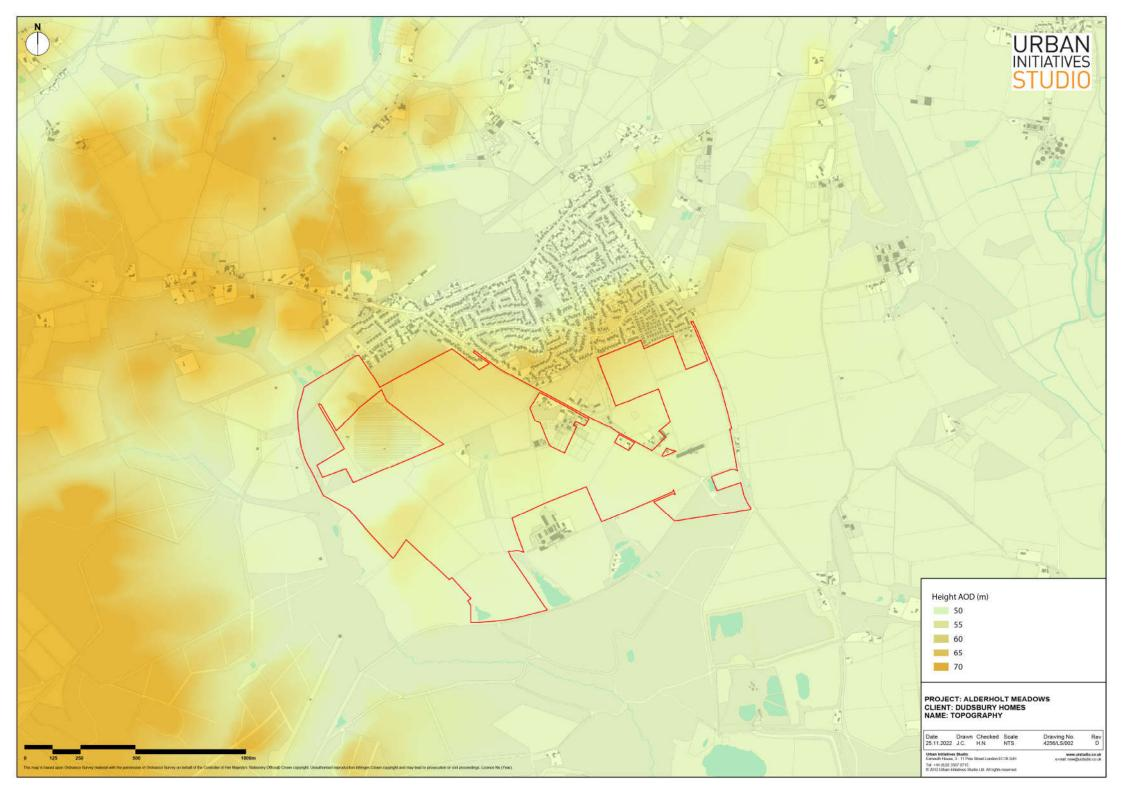
Urban Initiatives Studio Limited. Registered in England No. 8236922

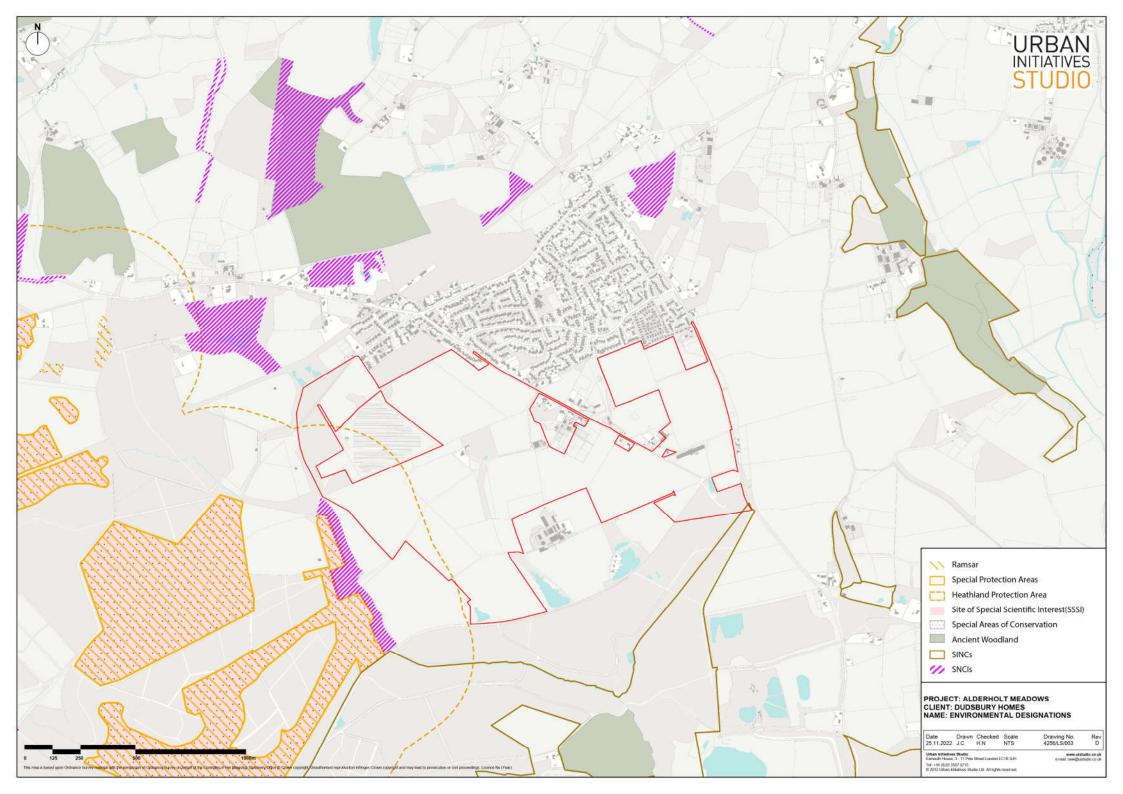


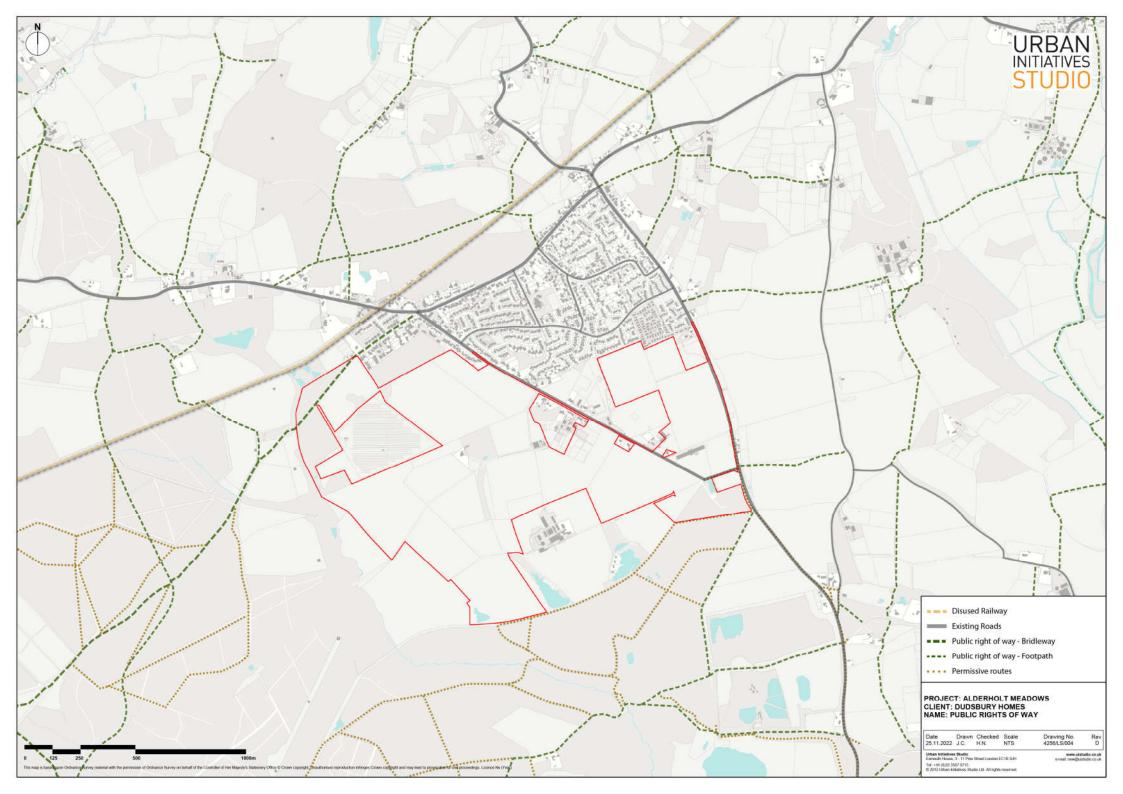
Exmouth House, 3-11 Pine Street London EC1R 0JH

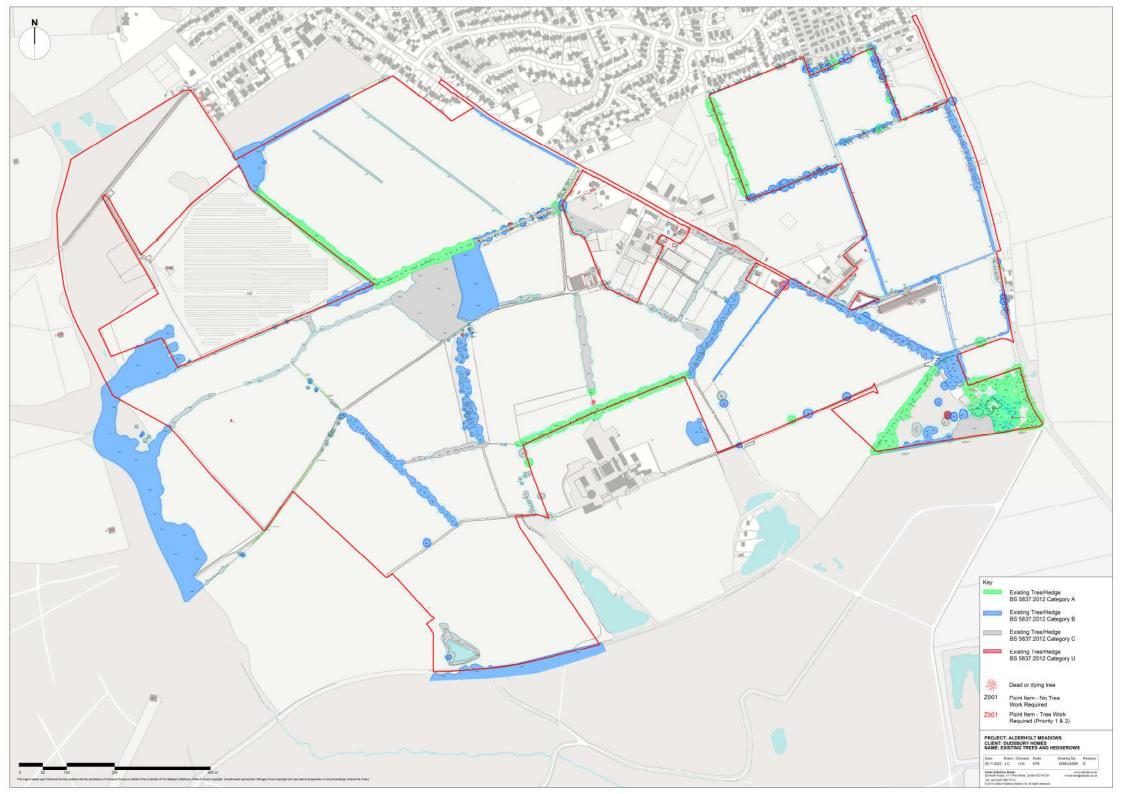
+44 (0)20 3567 0715 www.uistudio.co.uk

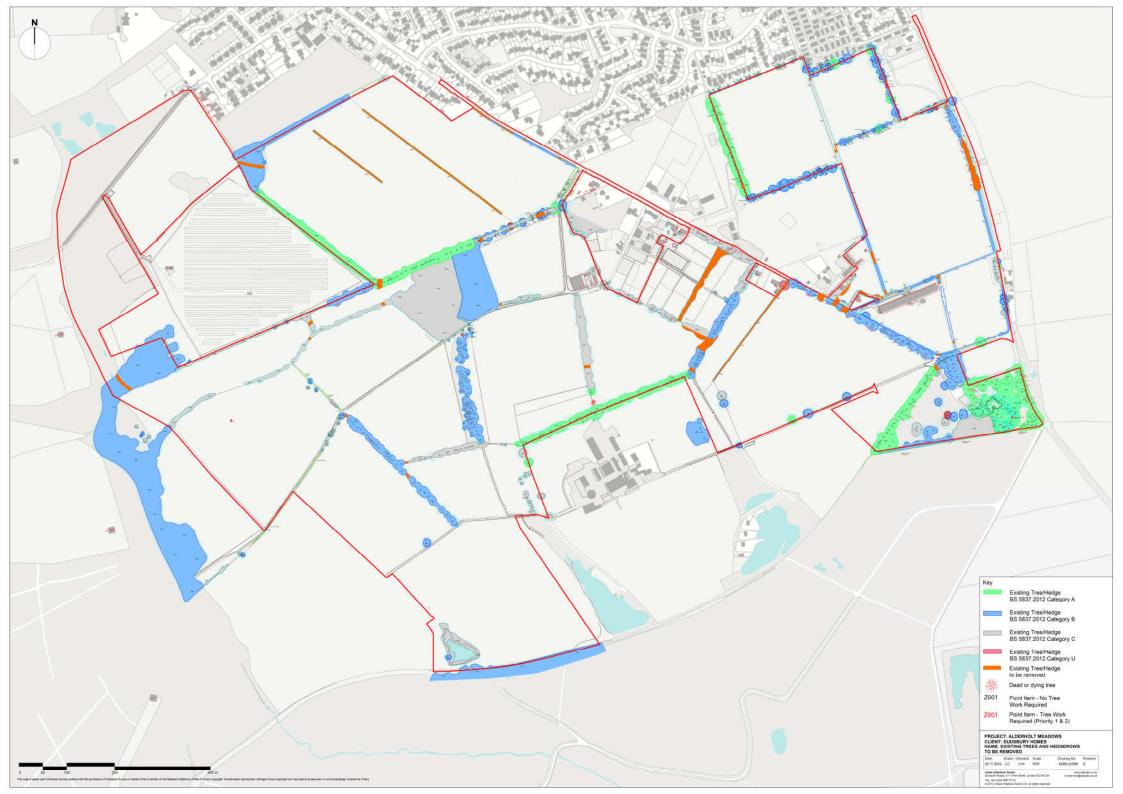


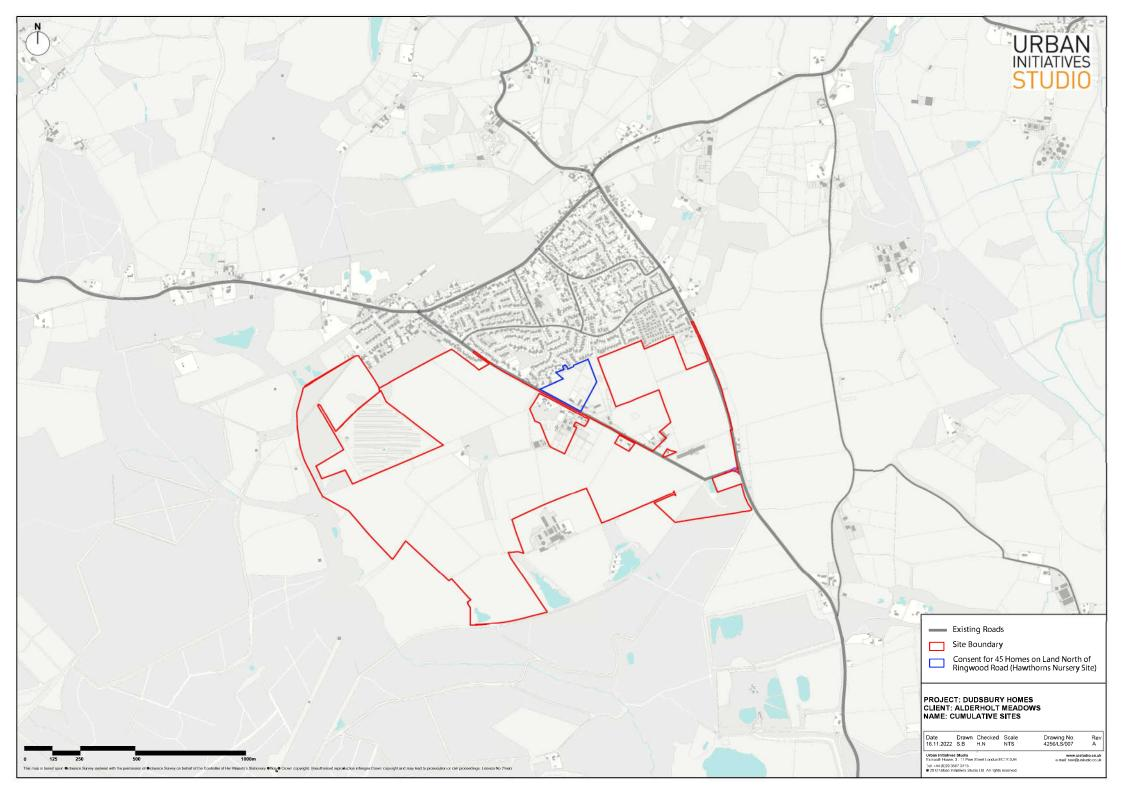


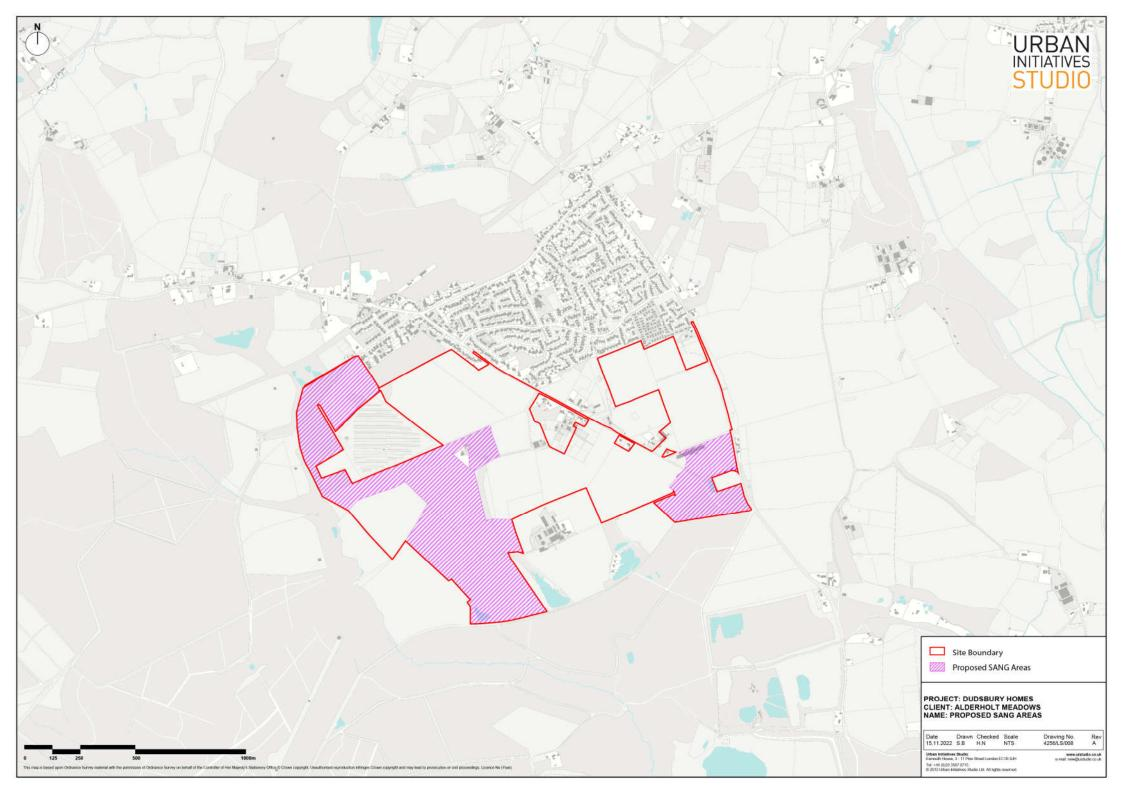


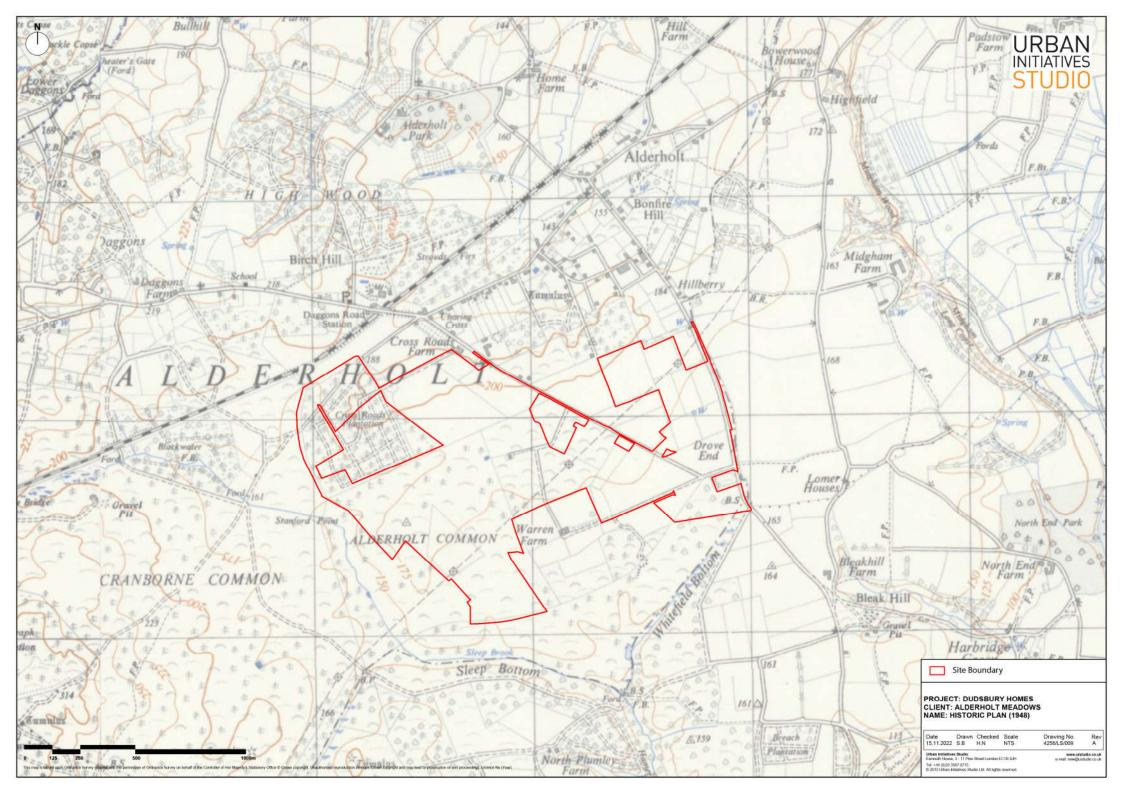


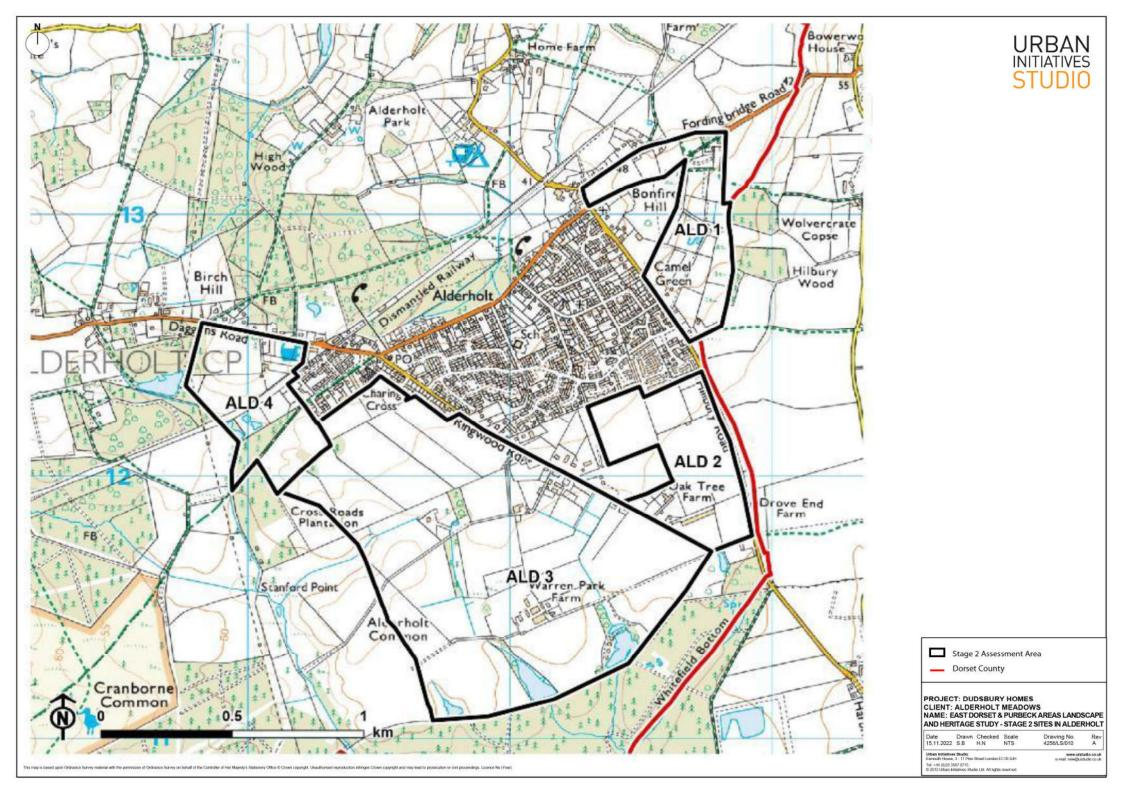


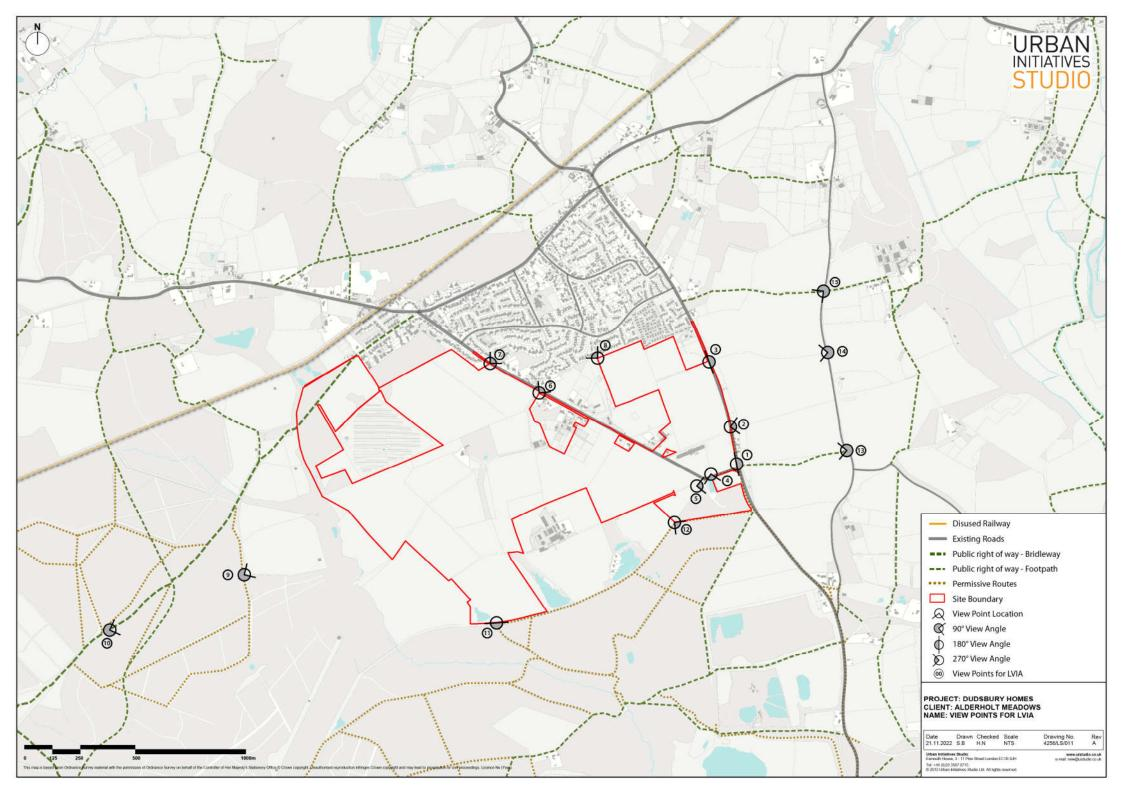


















Site boundary SANG Boundary Existing trees / woodland Existing hedgerow Proposed tree / woodland Proposed hedgerow Open grass area Wildflower meadow Pond Swale Wetland / reedbed Path network Boardwalk -Children's play area (formal) 4 Playful landscape SANG car park SANG info point / seating Allotments I Solar Array

PROJECT: DUDSBURY HOMES CLIENT: ALDERHOLT MEADOWS NAME: LANDSCAPE STRATEGY PLAN

Date Drawn Checked Scale 25.11.2022 S.B. H.N. NTS

Urban Initiatives Studio
Exmouth House, 3 - 11 Pine Street London EC1R 0JH
Tel: +44 (0)20 3567 0715
© 2012 Urban Initiatives Studio Ltd. All rights reserved.





Site boundary Existing trees / woodland

Existing hedgerow
Proposed tree / woo

Proposed tree / woodland

Proposed hedgerow

Proposed fruit trees

PROJECT: DUDSBURY HOMES
CLIENT: ALDERHOLT MEADOWS
NAME: LANDSCAPE STRATEGY PLAN EXISTING AND PROPOSED TREES

Date Drawn Checked Scale 07.12.2022 S.B H.N NTS

ed Scale Drawing No. NTS 4256/LS/013

Urban Initiatives Studio
Exmouth House, 3 - 11 Pine Street London EC1R 0JH
Tel: +44 (0)20 3567 0715
© 2012 Urban Initiatives Studio Utd. All rights reserved.

www.uistudio.co.uk e-mail: new@uistudio.co.uk

